190-192 High Street, Slough

Ref: P/03079/017



2 - Site location





3 - Aerial context





4 – Application site from The High Street





6 – Site from Herschel Street





7 – Site Access from Park Street





8 – Adjacent locally listed buildings



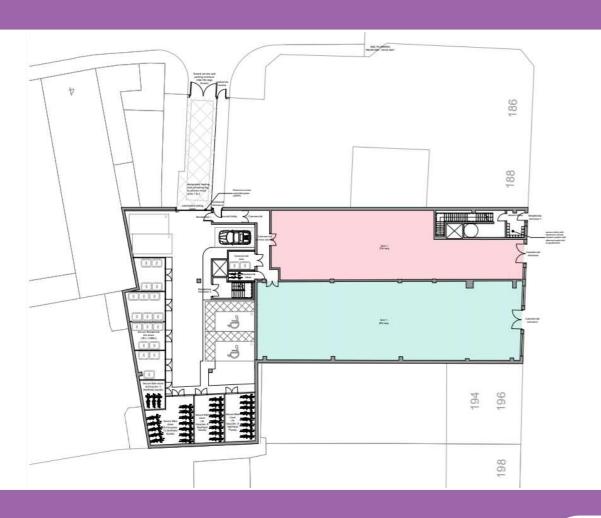


9 – Park Street towards adjacent building



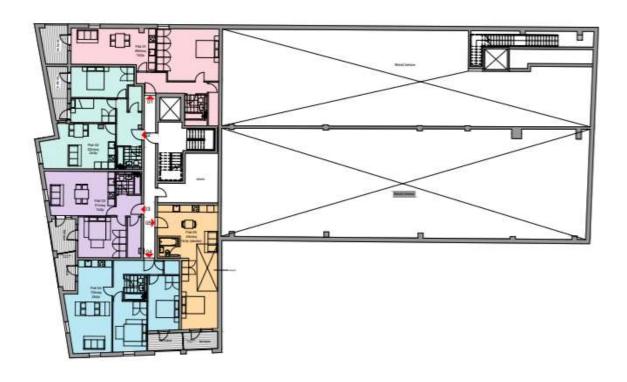


10- Proposed ground floor plan



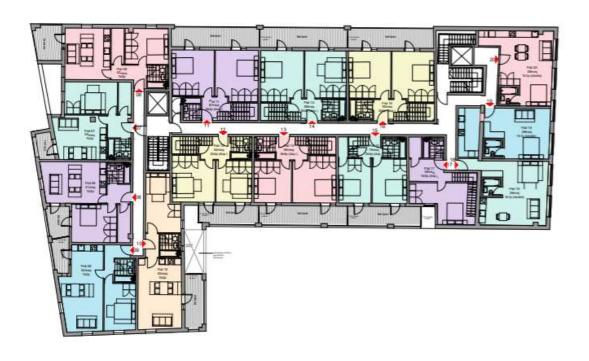


11 – Proposed first floor plan





12 – Proposed second floor plan



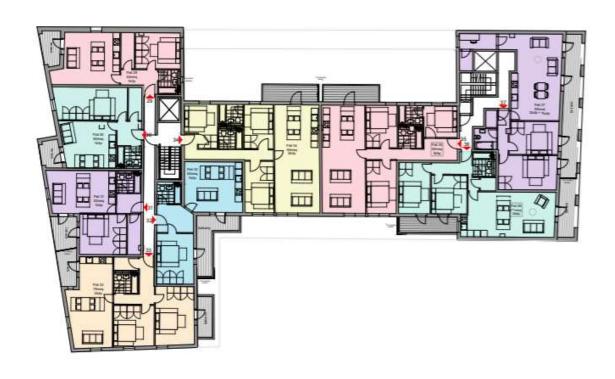


13 – Proposed third floor plan



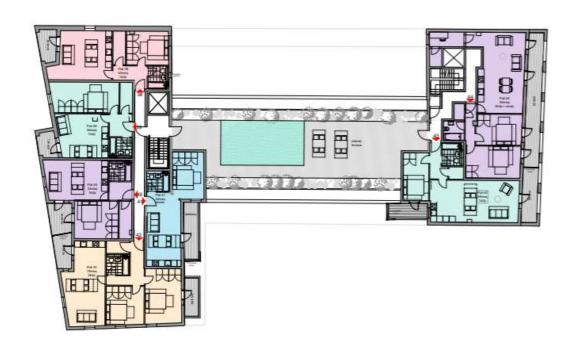


14 – Proposed fourth floor plan



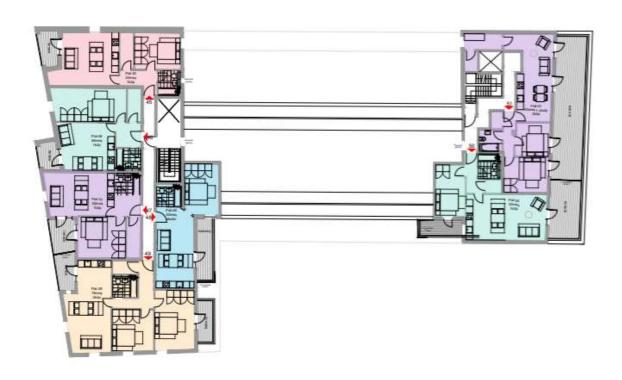


15 – Proposed fifth floor plan



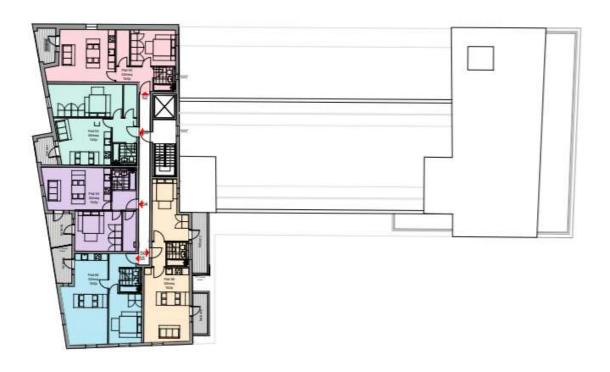


16 – Proposed sixth floor plan





17 – Proposed seventh floor plan





18 – Proposed eighth floor plan



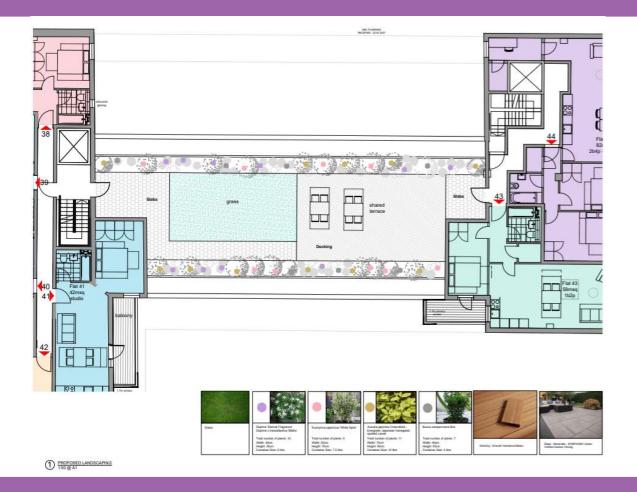


19 – Proposed ninth floor plan



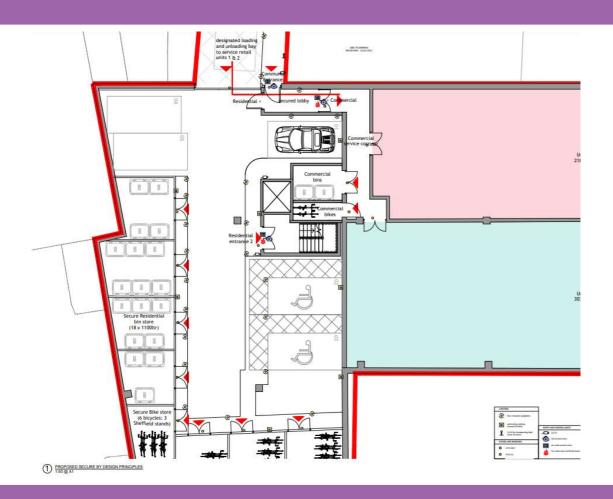


20 – Proposed roof garden



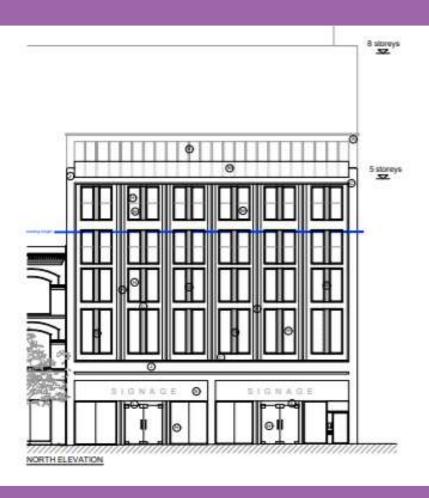


21 – Proposed ground floor service area



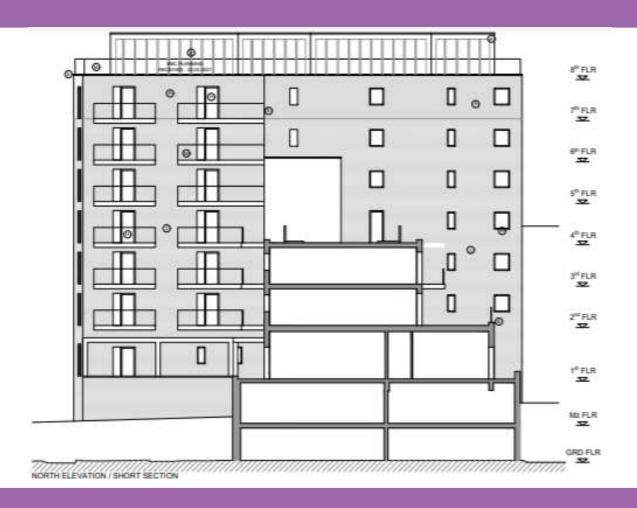


22 – Proposed High Street elevation





23 – Proposed northern elevation



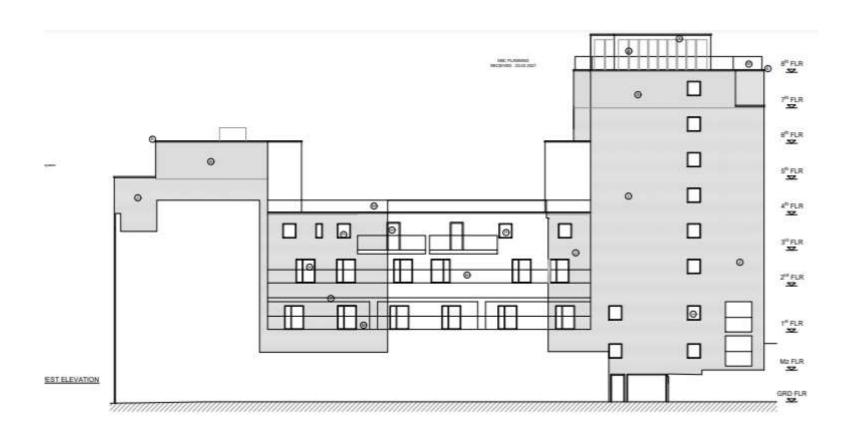


24 – Proposed southern elevation





25 – Proposed western elevation



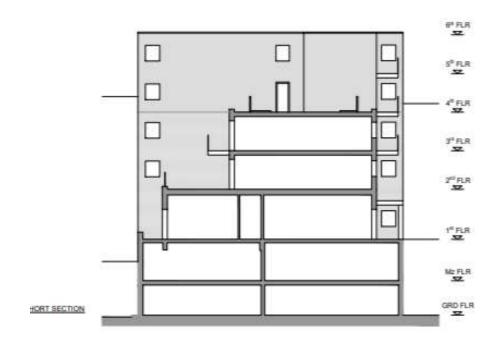


26 – Proposed eastern elevation





27 – Proposed southern elevation






28 – Proposed streetscene elevation





















33 – Massing Drawing



